1 2	ADOPTED: 11/13/18 EFFECTIVE: 11/29/18
3 4	
5	
6 7	SNOHOMISH COUNTY COUNCIL SNOHOMISH COUNTY, WASHINGTON
8 9	ORDINANCE NO. 18-059
10 11 12	RELATING TO THE GROWTH MANAGEMENT ACT, AMENDING THE TRANSPORTATION ELEMENT OF THE SNOHOMISH COUNTY GROWTH MANAGEMENT ACT
13 14	COMPREHENSIVE PLAN (GPP 18-6 – TRANSPORTATION ELEMENT)
15 16 17	WHEREAS, RCW 36.70A.130 directs counties planning under the Growth Management Act (GMA), chapter 36.70A RCW, to consider amendments and revisions to the GMA Comprehensive Plan (GMACP) or development regulations on a regular basis; and
18	
19 20	WHEREAS, the Snohomish County Department of Public Works (DPW) completed the East/West Corridor High Capacity Transit Study that recommends additional crossing
21 22 23	opportunities of I-5 including a new 148 th St SW arterial and bicycle crossing connecting Ash Way and Meadow Rd; and
24	WHEREAS, the East/West Corridor High Capacity Transit Study also recommends a realignment of Ash Way so that the signalized Ash Way intersection with 164th St SW is farther
25 26 27	west from I-5, creating fewer traffic conflicts; and
28	WHEREAS, the Snohomish County Council ("county council") has determined that the
29 30 31	consideration of the proposed amendments and revisions to the Transportation Element (TE) of the GMACP would promote a county purpose as established under RCW 36.70A.130; and
32	WHEREAS, on September 27, 2017, the county council approved, by Motion No. 17-
33 34	290, a list of proposed county-initiated GMACP amendments for consideration and final action in 2018, and authorized the Snohomish County Executive, through the Department of Planning
35 36	and Development Services (PDS) with participation from DPW, to process the proposals consistent with chapter 30.73 Snohomish County Code (SCC); and
37	consistent with chapter 30.73 Shohomish County Code (SCC), and
38	WHEREAS, included in Motion No. 17-290 was a proposed amendment, known as GPF
39 40	18-6 – Transportation Element, a placeholder proposal by DPW to revise the Arterial Circulation Map, the Bicycle Facility System Map, and the TE; and
41 42	WHEREAS, pursuant to chapter 30.73 SCC, DPW completed final review and evaluation
1 2	of the GPP 18-6 – Transportation Element proposal and forwarded recommendations to the
44	Snohomish County Planning Commission ("planning commission"); and
	ORDINANCE NO. 18-059 RELATING TO THE GROWTH MANAGEMENT ACT, AMENDING THE TRANSPORTATION ELEMENT

WHEREAS, on April 24, 2018, DPW briefed the planning commission on the GPP 18-6 – Transportation Element; and

WHEREAS, the planning commission held a public hearing on May 22, 2018, to receive public testimony on the proposed GPP 18-6 – Transportation Element, and recommended adoption of the amendments contained in this ordinance, as shown in its recommendation letter of June 7, 2018; and

WHEREAS, on September 19, 2018, at the hour of 6:30 p.m., October, 31, 2018, at the hour of 10:30 a.m., and November 13, 2018, at the hour of 9:00 a.m., the county council held a public hearing, after proper notice, and considered public comment and the entire record related to the proposed amendments contained in this ordinance; and

WHEREAS, following the public hearing, the county council deliberated on the proposed amendments contained in this ordinance;

NOW, THEREFORE, BE IT ORDAINED:

Section 1. The county council adopts the following findings in support of this ordinance:

- A. The foregoing recitals are adopted as findings as if set forth fully herein.
- B. The GPP 18-6 proposal amends the Arterial Circulation Map in the Transportation Element (TE) of the GMACP to add two projects that will improve east/west capacity and traffic operations. The two projects are: (1) a new 148th St SW crossing over I-5 between Ash Way and Meadow Rd; and (2) a realignment of Ash Way.
- C. The GPP 18-6 proposal amends the Countywide Bicycle Facility System Map in the Transportation Element (TE) of the GMACP to add bicycle facilities associated with the new 148th St SW overcrossing of I-5 connecting Ash Way and Meadow Rd and the realignment of Ash Way.
- D. The GPP 18-6 proposal updates the Snohomish County arterial Mileage by Functional Classification table to be consistent with changes made to the maps.
- E. The GPP 18-6 proposal is consistent with Goal 3 of the GMA, RCW 36.70A.020(3): "Transportation. Encourage efficient multimodal transportation systems that are based on regional priorities and coordinated with county and city comprehensive plans."
- F. The GPP 18-6 proposal is consistent with the following Multicounty Planning Policies (MPPs) contained in the Puget Sound Regional Council's (PSRC) Vision 2040:

1		
2		MPP-T-9, "Coordinate state, regional, and local planning efforts for transportation
3		through the Puget Sound Regional Council to develop and operate a highly
4		efficient, multimodal system that supports the regional growth strategy."
5		
6		MPP-T-14, "Design, construct, and operate transportation facilities to serve all
7		users safely and conveniently, including motorists, pedestrians, bicyclists, and
8		transit users, while accommodating the movement of freight and goods, as
9		suitable to each facility's function and context as determined by the appropriate
10		jurisdictions."
11		
12		MPP-T-15, "Improve local street patterns — including their design and how they
13		are used — for walking, bicycling, and transit use to enhance communities,
14		connectivity, and physical activity."
15		
16		MPP-T-16, "Promote and incorporate bicycle and pedestrian travel as important
17		modes of transportation by providing facilities and reliable connections."
18		
19		MPP-T-26, "Strategically expand capacity and increase efficiency of the
20		transportation system to move goods, services, and people to and within the urban
21		growth area. Focus on investments that produce the greatest net benefits to
22		people and minimize the environmental impacts of transportation."
23		
24	G.	The GPP 18-6 proposal is consistent with the following Countywide Planning Policy for
25		Snohomish County (CPP):
26		
27		TR-4, "The County and cities shall provide transportation facilities and services
28		that support the land use elements of their comprehensive plans, including
29		roadway capacities and nonmotorized options together with public transportation
30		services appropriate to the designated land use types and intensities by:
31		a. Maintaining and improving existing arterials, neighborhood streets, and
32		associated pedestrian, bicycle, and transit infrastructure in order to promote safe
33		and efficient use for all modes;
34		b. Providing a network of multimodal arterials based on a consistent classification
35		system and appropriate design standards that will improve connectivity,
36		circulation, and reduce vehicle miles of travel;
37		c. Using land use projections based on the Regional Growth Strategy and
38		implemented through local comprehensive plans to identify and plan for adequate
39		roadway, pedestrian, bicycle, and transit services to meet travel needs;

1 2 3	d. Reviewing land use designations where roadway capacity and/or transit service capacity cannot adequately serve or expect to achieve concurrency for development allowed under the designation;
4 5 6	e. Providing adequate access to and circulation for public service and priority for public transportation vehicles will be part of the planning for comprehensive plan land use designations and subsequent development as appropriate; and
7 8 9 10	f. Consulting with transit agencies, as appropriate, when planning future land use in designated transit emphasis corridors and in the area of high capacity transit stations for consistency with long-range transit agency plans and to ensure that the land use and transit services are mutually supported."
11 12 13 14	ne GPP 18-6 proposal is consistent with the following policies and objectives of nohomish County's General Policy Plan of the GMACP (GPP):
15 16 17	Objective TR 1.B, "Prepare long-range plans for future highway and arterial roadways providing direct connections and adequate rights-of-way in consideration of existing and future development."
18 19 20 21	Policy TR 1.B.5, "Future roadways and improvements of existing roads shall be planned to enhance multimodal traffic flow and the connectivity of countywide arterial roadways."
22 23 24 25	Objective TR 2.A, "In cooperation with the cities and transit operating agencies, make the designated centers the focus of residential and employment growth and transportation investment in unincorporated county areas."
26 27 28 29	Policy TR 2.A.1, "Roadways serving designated centers shall be redesigned, improved, and maintained as principal and minor arterials for multimodal travel."
30 31 32	Policy TR 2.A.2, "A transit-supportive transportation system shall be provided that links designated centers."
33 34 35	Policy TR 2.A.3, "Regional and metropolitan centers shall be connected with high-capacity transit and HOV lanes on state routes."
36 37 38	Policy TR 2.A.5, "A regionally coordinated system of bikeways and walkways shall be planned to serve the designated centers and transportation centers."
39 40	Policy TR 2.E.3, "Safe, pleasant and convenient access shall be provided for pedestrians and bicyclists as well as efficient transfer between all modes of travel."

41

1 1	234567890123456		
1	5		
1	7 8		
1	890123456789012		
2	0		
2	1		
2	3		
2	4		
2	5		
2	6		
2	7		
2	8		
2	9 1		
ა 3	1		
3	3		
3	4		
3	3 4 5		
J	U		
3	1		
	8		
_	9		
-	1		
4	_		
•	_		

1

Policy TR 3.A.3, "A safe system of bicycle and pedestrian facilities shall be planned for, tying together residential areas, schools, recreation areas, business areas, transit stops and transfer points, and centers."

Policy TR 4.A.1, "Pedestrian facilities shall be encouraged that maintain access between public facilities and residential areas, especially where they serve a safety purpose."

Objective TR 5.D, "Participate with the cities, transit agencies, Sound Transit and WSDOT in a cooperative planning process for public transportation and high-capacity transit."

Policy TR 6.D.5, "Investment in nonmotorized transportation improvements within and between urban centers that serve transit station areas within transit emphasis corridors shall be encouraged."

- . Procedural requirements.
 - 1. The proposal is a Type 3 legislative action pursuant to SCC 30.73.010.
 - 2. The environmental impacts of this proposal are within the range of impacts analyzed by the draft environmental impact statement (DEIS) and final environmental impact statement (FEIS) during the Update to the GMACP in 2015. No new probable significant adverse environmental impacts from this proposal have been identified. Therefore, State Environmental Policy Act (SEPA) requirements with respect to this non-project action have been met through issuance on July 13, 2018, of Addendum No. 14 to the FEIS for the 2015 Update to the GMACP.
 - 3. Pursuant to RCW 36.70A.106(1), a notice of intent to adopt this ordinance was transmitted to the Washington State Department of Commerce for distribution to state agencies on April 10, 2018.
 - 4. The public participation process used in the adoption of this ordinance complies with all applicable requirements of the GMA and the SCC.
 - 5. The Washington State Attorney General last issued an advisory memorandum, as required by RCW 36.70A.370, in December of 2015 entitled "Advisory Memorandum: Avoiding Unconstitutional Takings of Private Property" to help local governments avoid the unconstitutional taking of private property. The process outlined in the State Attorney General's 2015 advisory memorandum was used by Snohomish County in objectively evaluating the regulatory changes proposed by this ordinance.

J. This ordinance is consistent with the record as set forth in DPW staff reports relating to this proposal dated April 6, 2018, and May 22, 2018.

Section 2. The county council makes the following conclusions:

- A. The proposed GPP 18-6 is consistent with and complies with the procedural and substantive requirements of the GMA.
- B. The proposed GPP 18-6 is consistent the requirement of RCW 36.70A.070(6) which directs counties planning under the GMA to include within their comprehensive plans a transportation element that implements and supports the adopted land use element of its comprehensive plan.
- 11 C. The proposed GPP 18-6 is consistent with the MPPs, CPPs, and the goals, objectives, and policies of the GPP.
 - D. All SEPA requirements with respect to this non-project action have been satisfied.
 - E. This proposal does not result in an unconstitutional taking of private property for a public purpose and does not violate substantive due process guarantees.

Section 3. The county council bases its findings and conclusions on the entire record before the county council, including all testimony and exhibits. Any finding which should be deemed a conclusion, and any conclusion which should be deemed a finding, is hereby adopted as such.

Section 4. Based on the foregoing findings and conclusions, chapter IV of the TE of the GMACP, last amended by Ordinance No.17-049 on September 27, 2017, is amended as indicated in Exhibit A to this ordinance, which is attached hereto and incorporated by reference into this ordinance.

Section 5. Based on the foregoing findings and conclusions, the Arterial Circulation Map, a map supporting the TE of the GMACP last amended by Ordinance No.17-049 on September 27, 2017, is amended as indicated in Exhibit B to this ordinance, which is attached hereto and incorporated by reference into this ordinance.

Section 6. Based on the foregoing findings and conclusions, The Countywide Bicycle Facility Map, a map supporting the TE of the GMACP, last amended by Ordinance No.17-049 on September 27, 2017, is amended as indicated in Exhibit C to this ordinance, which is attached hereto and incorporated by reference into this ordinance.

Section 7. The county council directs the Code Reviser to update SCC 30.10.060 pursuant to SCC 1.02.020(3).

Section 8. Severability and Savings. If any section, sentence, clause or phrase of this ordinance shall be held to be invalid by the Growth Management Hearings Board (Board), or unconstitutional by a court of competent jurisdiction, such invalidity or unconstitutionality shall not affect the validity or constitutionality of any other section, sentence, clause or phrase of this ordinance. Provided, however, that if any section, sentence, clause or phrase of this ordinance is held to be invalid by the Board or court of competent jurisdiction, then the section, sentence, clause or phrase in effect prior to the effective date of this ordinance shall be in full force and effect for that individual section, sentence, clause or phrase as if this ordinance had never been adopted. PASSED this 13th day of Nolumber, 2018. SNOHOMISH COUNTY COUNCIL Snohomish County, Washington ATTEST: Asst. Clerk of the Council **APPROVED EMERGENCY VETOED** Snohomish County Executive ATTEST: Approved as to form only: 7/23/18

ORDINANCE NO. 18- LCN
RELATING TO THE GROWTH MANAGEMENT ACT,
AMENDING THE TRANSPORTATION ELEMENT
OF THE SNOHOMISH COUNTY GROWTH MANAGEMENT ACT
COMPREHENSIVE PLAN
(GPP 18-6 – TRANSPORTATION ELEMENT)

Deputy Prosecuting Attorney



Exhibit A

Ordinance No. 18-059

GPP 18-6 – Amendments to the Transportation Element of the Snohomish County GMA Comprehensive Plan

Exhibit A: Text changes to chapter IV of the Transportation Element

1. Arterial Circulation Map

The County's arterial improvements are likely to be needed in stages over the next 20 years to adequately serve the county's land use element under the comprehensive plan and support the multimodal transportation system serving Snohomish County. The Arterial Circulation Map (Map 1) presents the recommended roadway circulation network that includes county arterial roadways and state highways. The Arterial Circulation Map shows the expanse and coverage of county roadways and state highways and their functional classes. Arterials are classified as an interstate, freeway/expressway, principal arterial, minor arterial, major collector, or minor collector. Non-arterial roads are classified as local roads, these functional classes are described in more detail below.

All roadways maintained by the County have been classified for funding purposes using the federal functional classification system, which reflects the function, traffic levels and composition, roadway and streetscape design, access, and frontage improvements required for development and guides programming of roadway improvements. County roadways are classified as principal arterial, minor arterial, major collector, minor collector or local access road on the Arterial Circulation Map.

- Interstate: Limited access, divided highways linking major urban areas.
- **Freeway/Expressway:** Directional travel lanes usually separated by a physical barrier with limited access and egress points (on- and off-ramps or very limited number of atgrade intersections). Abutting land uses are not directly served by freeways/expressways.
- **Principal Arterial:** Roadways serving major centers of metropolitan areas and providing a high degree of mobility. Abutting land uses can be served directly by principal arterials via driveways or at-grade intersections.
- Minor Arterial: Roadways providing intra-community continuity and connectivity to the higher arterial system. Minor arterials provide a greater level of access to abutting land uses than principal arterials.
- **Major Collector:** Roadways funneling traffic from local roads to the arterial network and providing a high level of property access. Major collectors are generally longer, have

Exhibit A Ordinance No. 18-059

GPP 18-6 – Amendments to the Transportation Element of the Snohomish County GMA Comprehensive Plan

more travel lanes, have lower connecting driveway densities, have higher speed limits, and carry higher traffic volumes than minor collectors.

• **Minor Collector:** Roadways funneling traffic from local roads to the arterial network and providing a high level of property access. Minor collectors are generally shorter, have fewer travel lanes, have higher connecting driveway densities, have lower speed limits, and carry lower traffic volumes than major collectors.

All roads not classified as any of the preceding categories are called local roads. Local roads primarily provide access to abutting land uses and connect traffic to the higher collector and arterial roadway network.

Table 13 summarizes county arterial mileage by functional class. Total arterial mileage within Snohomish County, excluding arterials within City boundaries, is approximately 807 808. The mileage shown in Table 13 only includes state highways and county arterials.

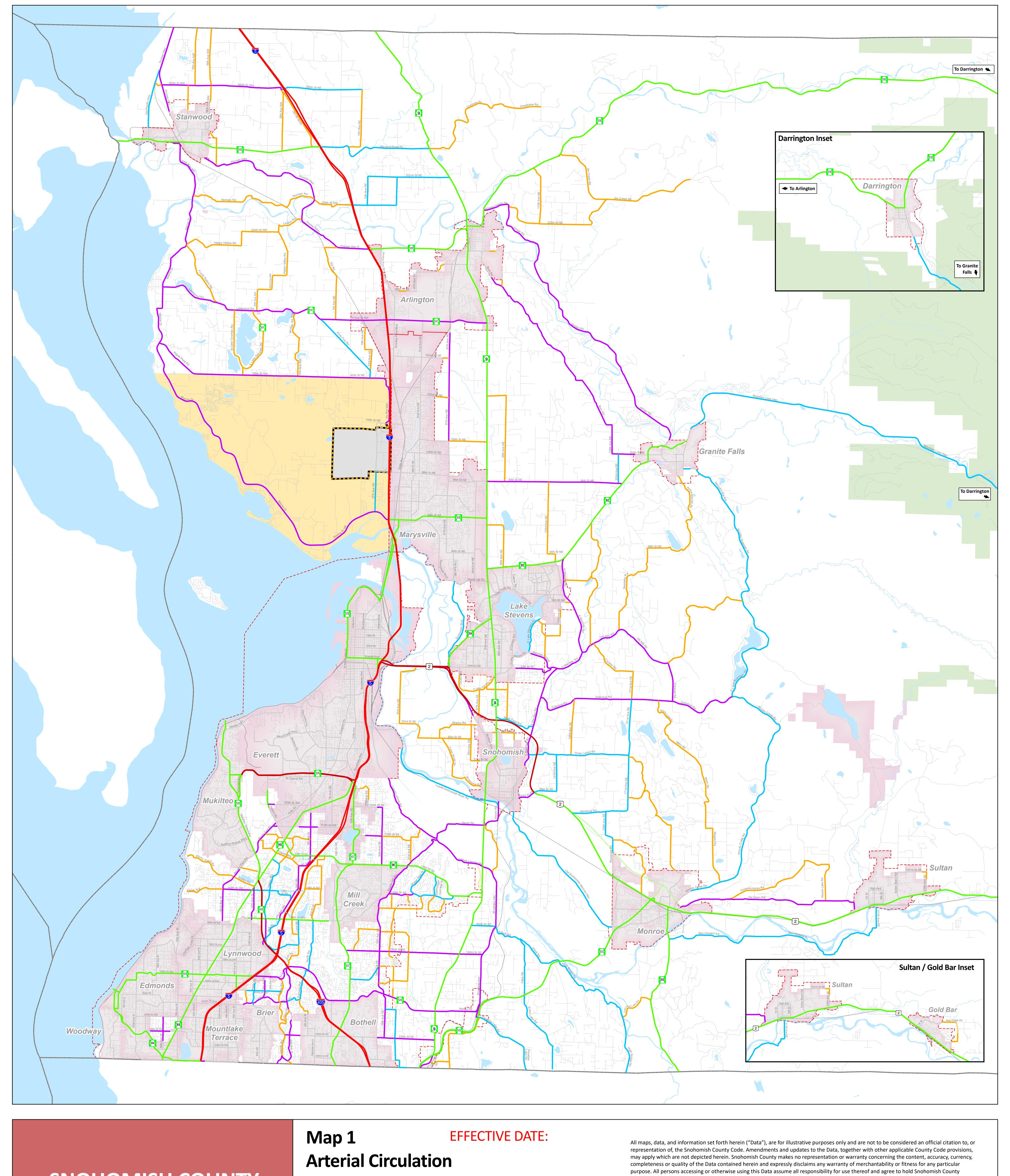
Table 13

County Arterial Mileage by Functional Classification


Functional Classification	Arterial Mileage		
Interstate	45		
Freeway/Expressway	16		
Principal Arterial	214		
Minor Arterial	183		
Major Collector	152		
Minor Collector	184		
Recommended Principal Arterial	6		
Recommended Minor Arterial	1		
Recommended Major Collector	1 2		
Recommended Minor Collector	5		
TOTAL	807 <u>808</u>		

Exhibit B Ordinance No. 18-059

GPP 18-6 – Amendments to the Transportation Element of the Snohomish County GMA Comprehensive Plan



SNOHOMISH COUNTY GMA **COMPREHENSIVE PLAN**



Miles

harmless from and against any damages, loss, claim or liability arising out of any error, defect or omission contained within said Data. Washington State Law, Ch. 42.56 RCW, prohibits state and local agencies from providing access to lists of individuals intended for use for commercial purposes and, thus, no commercial use may be made of any Data comprising lists of individuals contained herein.


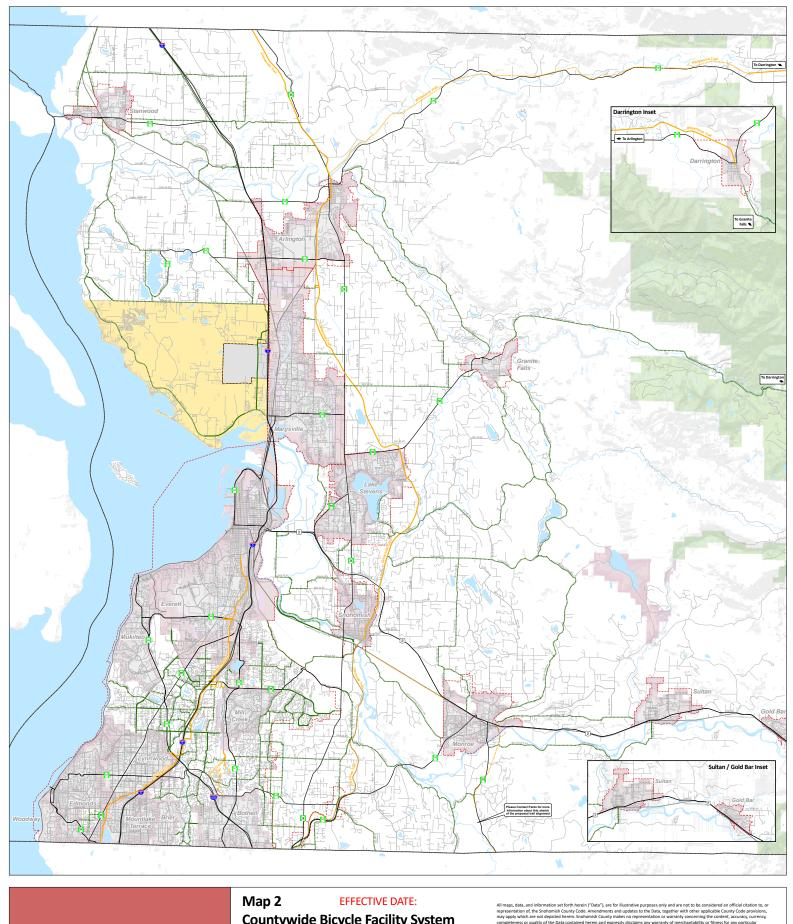




Exhibit C Ordinance No. 18-059

GPP 18-6 – Amendments to the Transportation Element of the Snohomish County GMA Comprehensive Plan



SNOHOMISH COUNTY GMA COMPREHENSIVE PLAN

Countywide Bicycle Facility System

County Trail Municipal Bikeway County Boundary Interstate/ State Highway* National Forest



