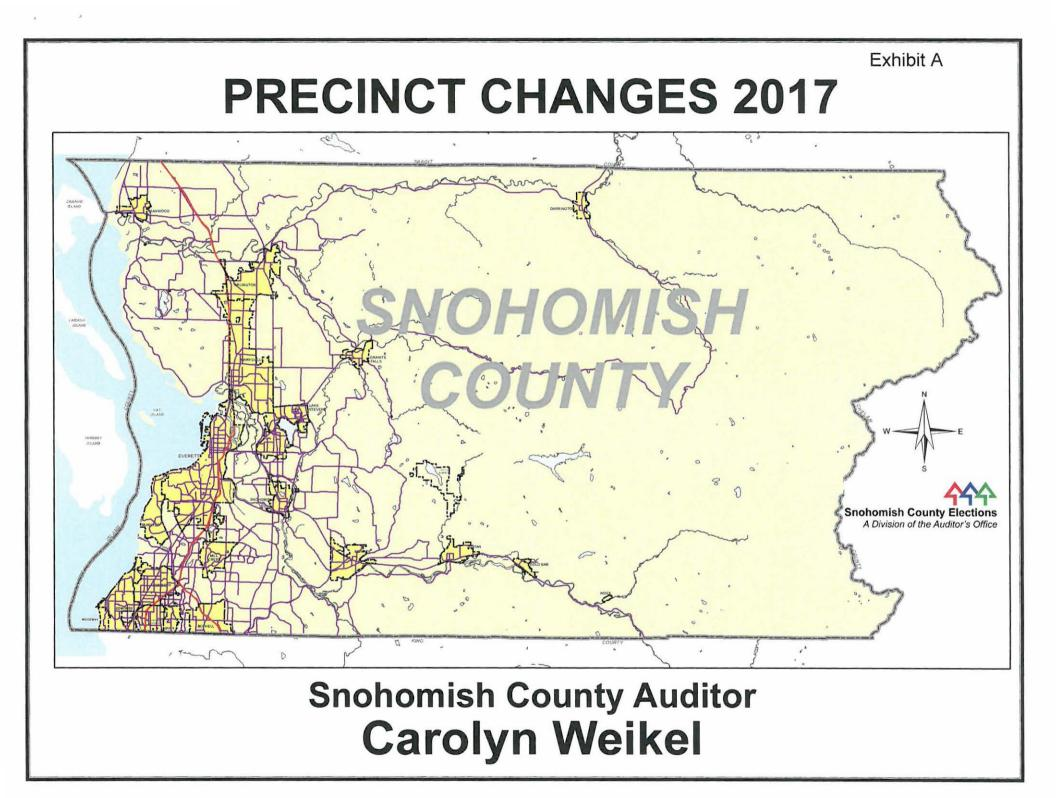
h	
1 2	SNOHOMISH COUNTY COUNCIL SNOHOMISH COUNTY, WASHINGTON
3 4	ORDINANCE NO. 17-012
5 6 7 8	ADOPTING CHANGES IN VOTING PRECINCTS PURSUANT TO RCW 29A.16.040, RCW 29A.16.050 AND CHAPTER 2.47 SCC; AMENDING CHAPTER 2.47 SNOHOMISH COUNTY CODE
9	
10	WHEREAS, SCC 2.47.040(2) provides that the County Auditor may temporarily
11 12	adjust precinct boundaries to maintain conformance with applicable state laws, and that
12	such revisions to voting precincts must be submitted to the County Council for adoption
13 14	by ordinance no later than May 1 of each year; and
14 15	WHEREAS, Exhibit A attached hereto sets forth the precinct changes made by the
16	Auditor since March 17, 2016, including those temporarily adjusted to maintain
17	conformance with applicable state law, resulting in a total of 775 voting precincts in
18	Snohomish County as of February 27, 2017. Exhibit A details 9 changes to precincts due
19	to city annexations and 15 administrative changes to precincts due to growth in the
20	number of voters in a precinct;
20	number of voters in a preemet,
22	NOW, THEREFORE, BE IT ORDAINED:
23	
24	Section 1. The Council finds that pursuant to the authority of SCC 2.47.040(2), the
25	Auditor made those adjustments to precinct boundaries since March 17, 2016, that are set
26	forth in Exhibit A, attached hereto and incorporated herein by this reference.
27	
28	Section 2. Snohomish County Code Section 2.47.030, last amended by Ordinance 16-012
29 30	on March 2, 2016, is amended to read:
30 31	2.47.030 Precincts adopted.
32	2.47.030 Freemets adopted.
33	(1) The adopted voting precinct boundaries for the county are those set forth in
34	the precinct map books maintained on file with the clerk of the council and the
35	Snohomish county auditor's office, subject to revision from time to time in accordance
36	with SCC 2.47.040.
37	
38	(2) To implement boundary changes resulting from redistricting following the
39	federal decennial census and to implement changes that are necessary to maintain
40	conformance with applicable laws in accordance with SCC 2.47.040, the precinct
41	boundaries adopted by subsection (1) are revised cumulatively as set forth in the
42	following documents:
43	-
44	(a) Exhibit A attached to Ordinance 02-016.
45	(b) Exhibit A attached to Ordinance 03-046.
46	
	Ordinance No. 17, 012

Ordinance No. 17 - 012

1	(c) Exhibit A attached to Ordinan	ce 04-054.	
2	(d) Exhibit A attached to Ordinan	ce 05-037.	
3	(e) Exhibit A attached to Ordinan	ce 06-035.	
4	(f) Exhibit A attached to Ordinand		
5	(g) Exhibit A attached to Ordinan		
6	(h) Exhibit A attached to Ordinan		
7	(i) Exhibit A attached to Ordinand		
8	(j) Exhibit A attached to Ordinand		
9	(k) Exhibit A attached to Ordinan		
10	(I) Exhibit A attached to Ordinand		
11	(m) Exhibit A attached to Ordinar		
12	(n) Exhibit A attached to Ordinan		
13	(o) Exhibit A attached to Ordinan		
14	(p) Exhibit A attached to Ordinan	ice 17- 012 .	
15			
16	Copies of these documents are on file with	th the clerk of the council and the Snohon	nish
17	county auditor's office.		
18	- #0	v •1	
19	PASSED this day of	April , 2017.	
20			
21		SNOHOMISH COUNTY COUNCIL	
22		Snohomish County, Washington	
23		(120000	
24			-
25		Chairperson	
26	ATTEST:		
27			
28	XI SIMA XAD		
29	M.EUM Tho Clerk of the Council, Asst.		
30	Clerk of the Council, Asst.		
31			
32	(LY APPROVED		
33	() EMERGENCY	./ /	
34	() VETOED	DATE: 4/6/17	
35			
36			
37		1 has Dram	
38		County Executive	<u>~</u>
39	ATTEST:		
40			
41	10 = 21		
42	ora O. Dalmer		
43			
44 45	Approved as to form only:		<u>א</u> י
45 46			D - I
40 47	Kmallin M Donal DPA		
- T /	/ Alazia		
	Ordinance No. 17/ 2/27117		

Adopting Changes to Voting Precincts; Amending Chapter 2.47 SCC 9



Statistics For 2017 Precinct Adjustments

5
Ļ
2
)
3
5
1

CONGRESSIONAL DISTRICT PRECINCT COUNT

DISTRICTS	2016	2017	Estimated Voters
CONGRESSIONAL DISTRICT #1	295	296	171,612
CONGRESSIONAL DISTRICT #2	420	421	250,627
CONGRESSIONAL DISTRICT #7	<u>58</u>	<u>58</u>	<u>33,521</u>
Totals	773	775	455,760
			Page 2

LEGISLATIVE DISTRICT PRECINCT COUNT

DISTRICTS	<u>2016</u>	<u>2017</u>	Estimated Voters
LEGISLATIVE DISTRICT #1	106	107	67,105
LEGISLATIVE DISTRICT #10	36	36	20,351
LEGISLATIVE DISTRICT #21	136	136	86,185
LEGISLATIVE DISTRICT #32	72	72	41,270
LEGISLATIVE DISTRICT #38	137	137	77,537
LEGISLATIVE DISTRICT #39	125	125	68,765
LEGISLATIVE DISTRICT #44	<u>161</u>	<u>162</u>	94,547
Total	773	775	455,760
			Page 3

COUNTY COUNCIL DISTRICT PRECINCT COUNT

DISTRICTS	2016	<u>2017</u>	Estimated Voters
COUNCIL DISTRICT #1	165	165	93,933
COUNCIL DISTRICT #2	143	143	80,349
COUNCIL DISTRICT #3	146	146	89,085
COUNCIL DISTRICT #4	151	152	96,592
COUNCIL DISTRICT #5	<u>168</u>	<u>169</u>	95,801
Totals	773	775	455,760
			Page 4

CRITERIA FOR ADJUSTING PRECINCT BOUNDARIES

To identify issues pertaining to precinct boundaries and the functional areas which might be impacted by the population, portions, descriptions and number of voting precincts, various factors have been reviewed. These include:

1. Boundary limitations

Legal requirements mandated by various RCW's require that precinct boundaries do not cross congressional, legislative, judicial, county council or municipal boundaries. These limitations might 'force' the creation of some precincts well below the target size.

2. Number of registered voters

The total number of registered voters per precinct shall not exceed the limit of 1,000 as set by the Snohomish County Council in SCC 2.47.

3. Precincts with school district splits

Since school districts are one of the most active districts having elections within the county, precincts with multiple school districts will be kept to an absolute minimum.

4. Growth potential of area

Growth potential is based on factors such as areas being within Urban Growth Areas and land parcel availability. Growth potential will be a factor in determining how close to the target size each precinct should be.

5. Precincts with multiple district splits

Areas with a large number of portions will be reviewed as to the possibility of reducing district splits within precinct boundaries.

6. Discontinuous precinct portions

Due to city annexations, various precincts have developed parts that are no longer contiguous with the main area of that precinct. These "islands" will be studied for possible merger into adjacent precincts.

7. Use of Census Boundary Standards

In all cases of boundary changes, Census Boundary Standards will be used where possible to designate new precinct lines.

MAP#		PRECINCT NAME	VOTERS BEFORE	TRANSFERRED	VOTERS AFTER	COMMENT
CITY A	NNEXA	TIONS				
	From	Cedarhome	606	-2	604	Tarte Annexation
1	То	Stanwood 5	802	2	804	Ord 1422 Finalized 7/25/2016
	From	NRV Tank Farm	0	0	0	Upper Bluff Annexation
2	То	Woodway 1	754	0	754	Ord 16-572 Finalized 7/29/2016
	From	Stanby	163	0	163	Ovenell Annexation
	From	Florence	243	0	243	Ord 1425 Finalized 8/25/2016
3	То	Stanwood 1	401	0	401	
	From	Spencer	3	0	3	Smith Island Annexation
4	То	Everett 5	693	0	693	Ord 3506-16 Finalized 8/30/2016

ADMINISTRATIVE CHANGES

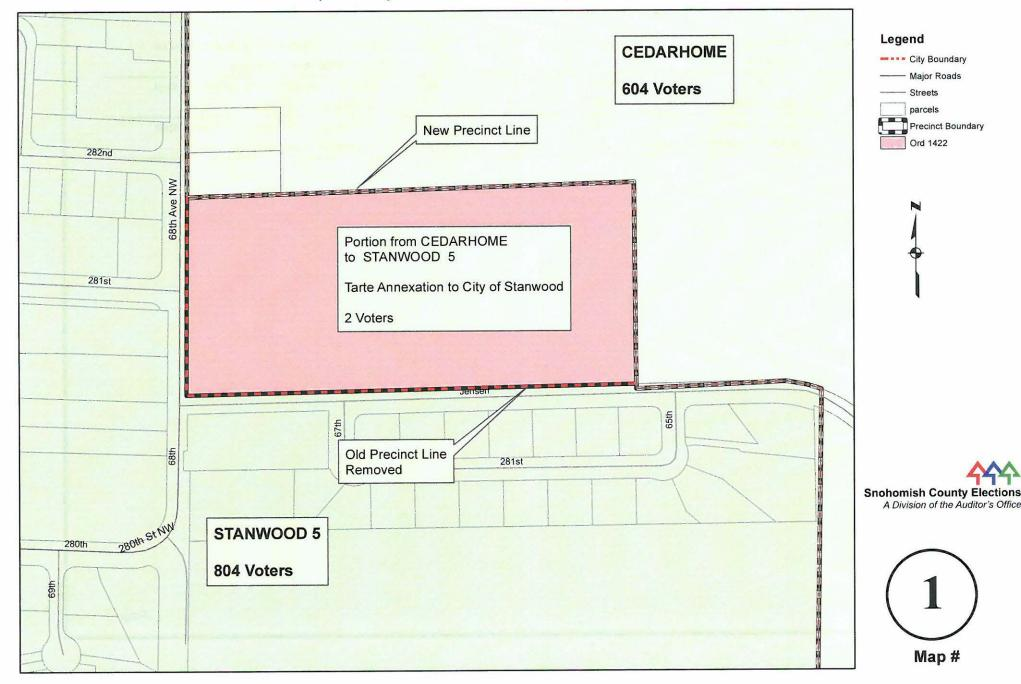
	From	So. Alderwood	1039	-120	918	Split due to county limits on the number
5	То	Samoea	787	120	907	of registered voters in a precinct
-	From	Redhawk	1056	-179	879	Split due to county limits on the number
6	То	Grannis	643	179	822	of registered voters in a precinct
	From	Willowdale	1027	-331	696	Split due to county limits on the number
7	То	Danvers (New)	0	331	331	of registered voters in a precinct
	From	Berkshire	1009	-301	708	Split due to county limits on the number
	То	Hearthstone	487	142	629	of registered voters in a precinct
8	То	Pinewood	482	159	641	

11	То	Lake Stevens 29 (New)	0	488	488	of registered voters in a precinct
	From	Lake Stevens 19	1212	-488	724	Split due to county limits on the number
10	То	Rivercrest	387	90	477	of registered voters in a precinct
	From	Jordan	1032	-90	942	Split due to county limits on the number
9	То	Pellerin	751	133	884	of registered voters in a precinct
	From	Centennial	1014	-133	881	Split due to county limits on the number

190

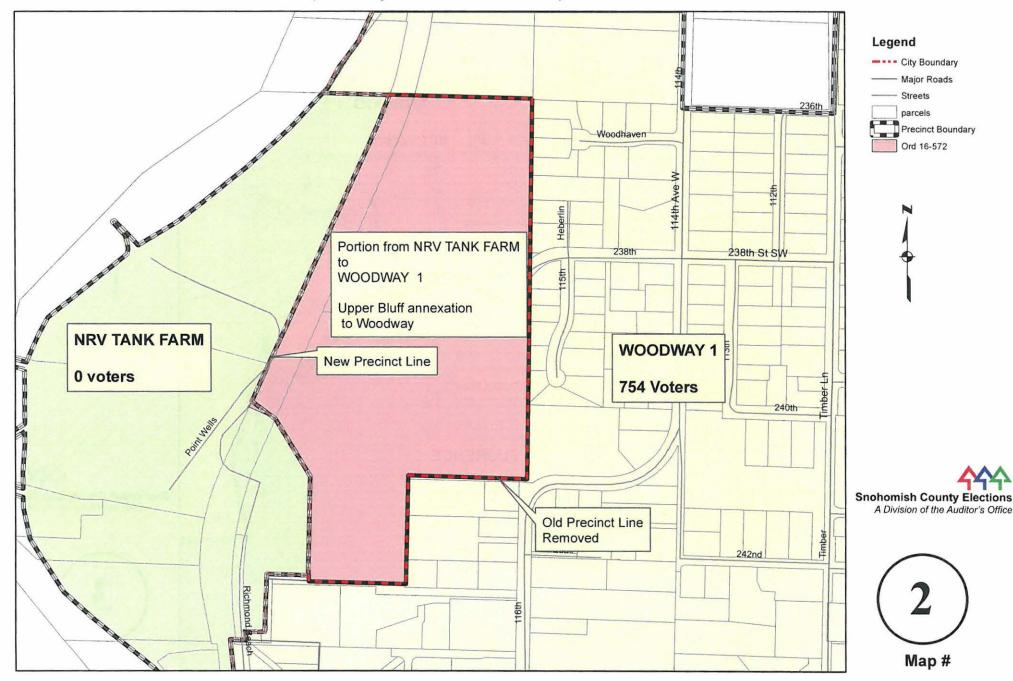
Page 7

CEDARHOME annexation into STANWOOD 5

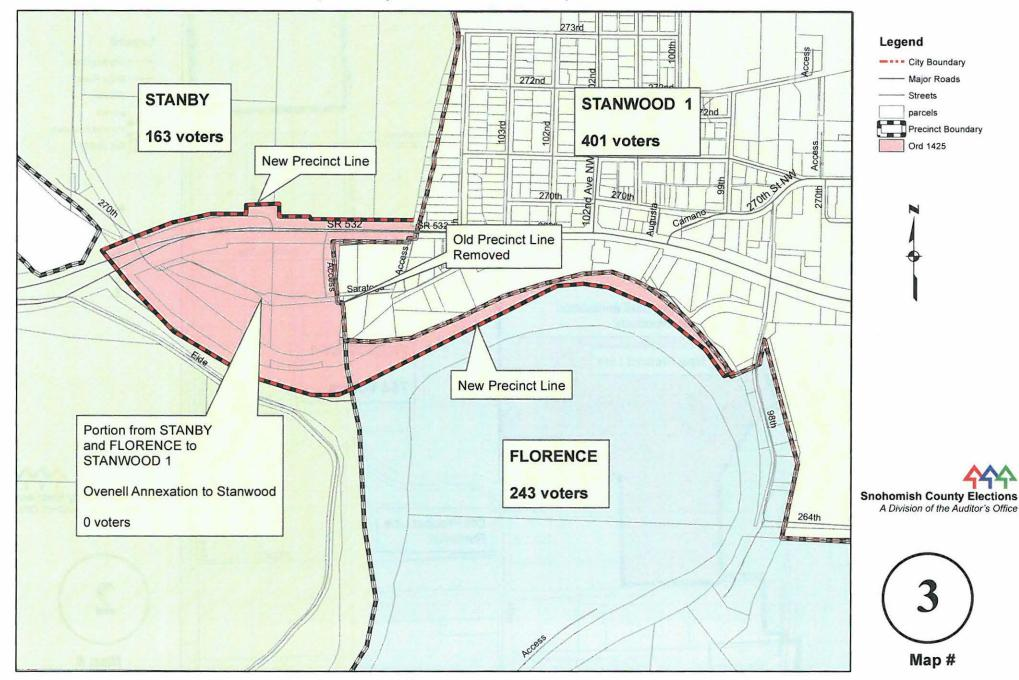


NRV TANK FARM annexation into WOODWAY 1

(County Council District 3)

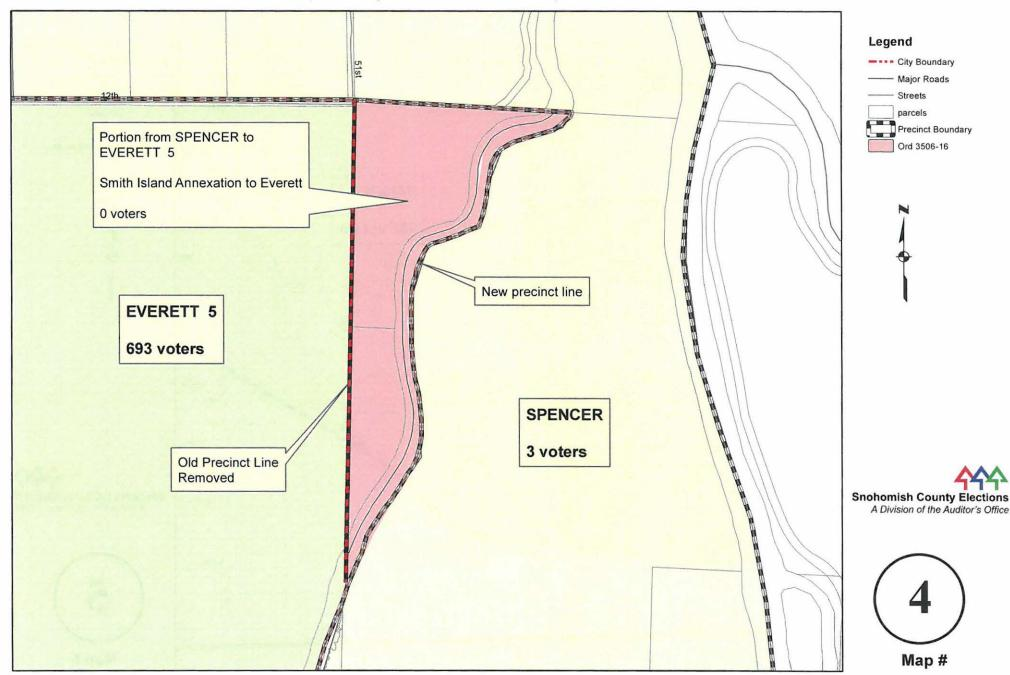


FLORENCE & STANBY annexation into STANWOOD 1

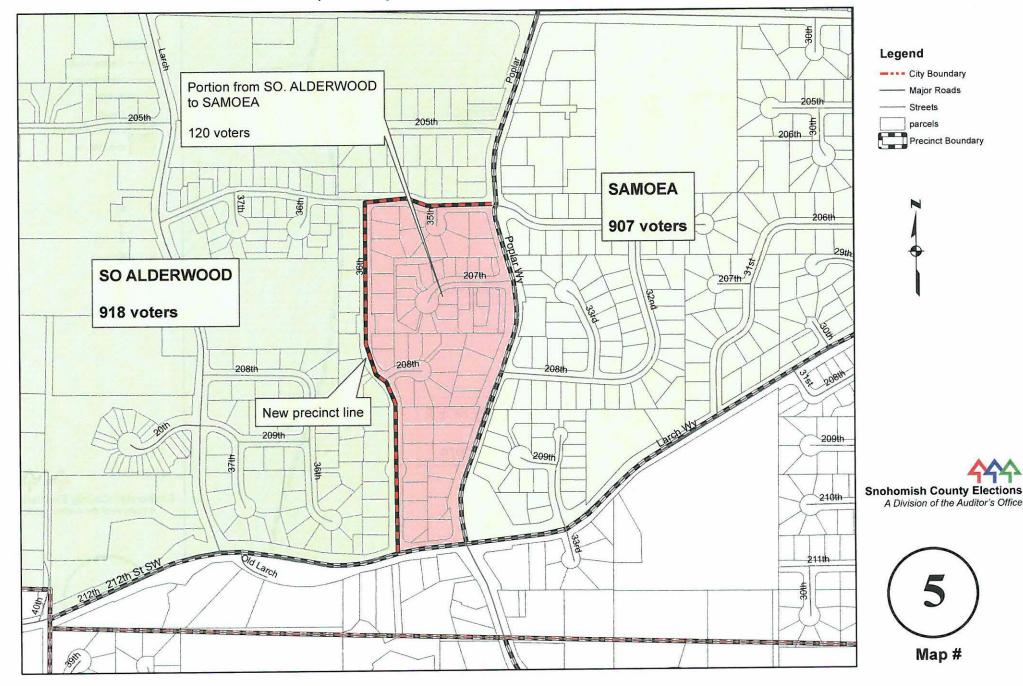


SPENCER annexation into EVERETT 5

(County Council District 2)

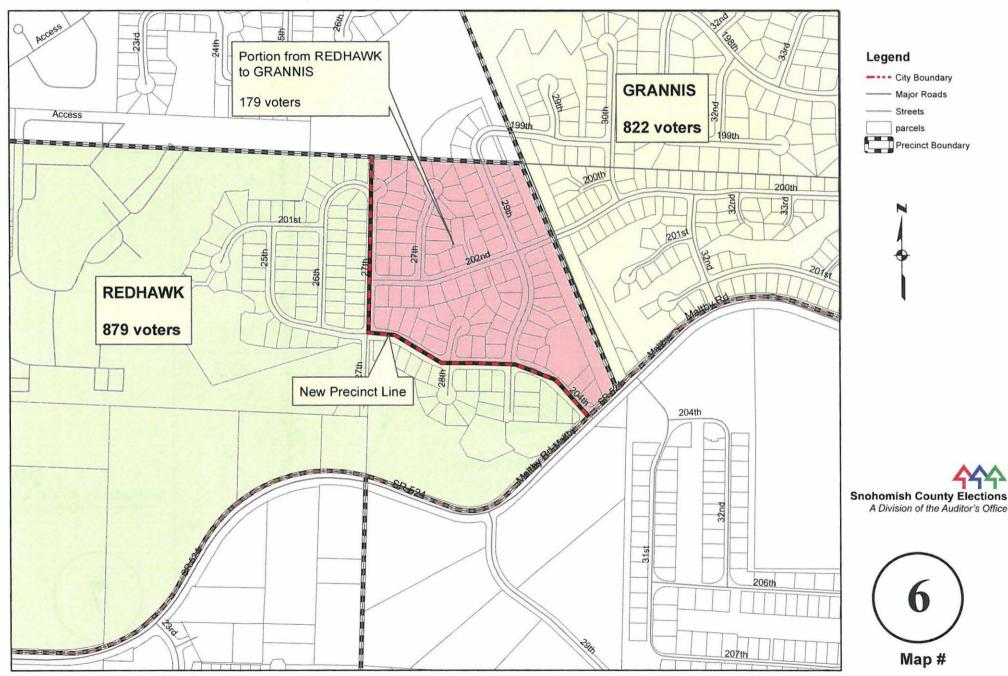


SO. ALDERWOOD to SAMOEA to reduce voter count

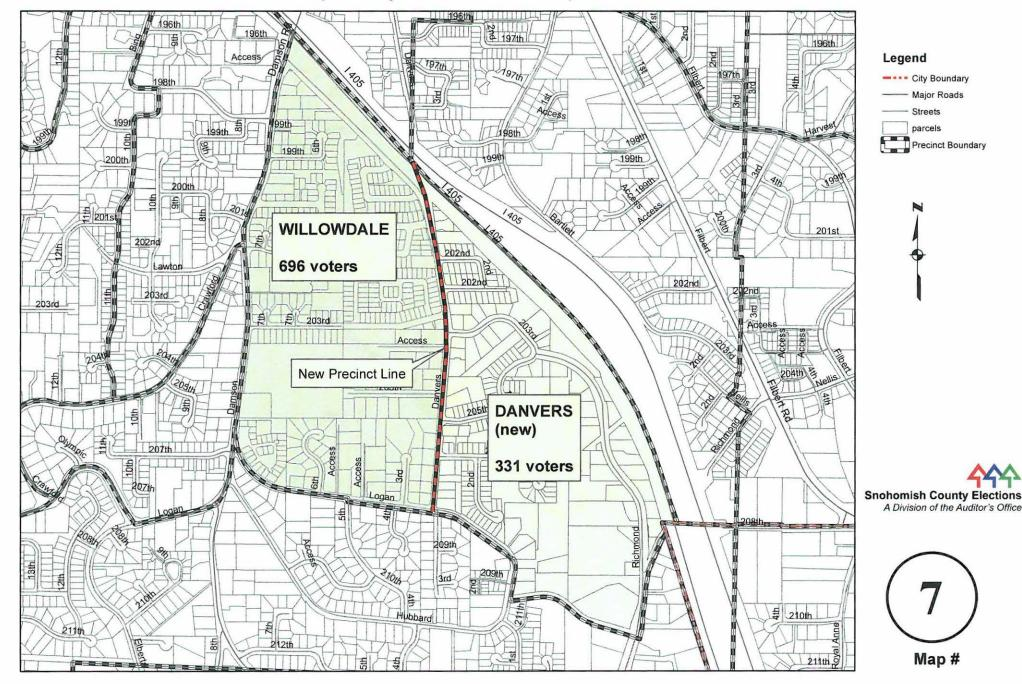


REDHAWK to GRANNIS to reduce voter count

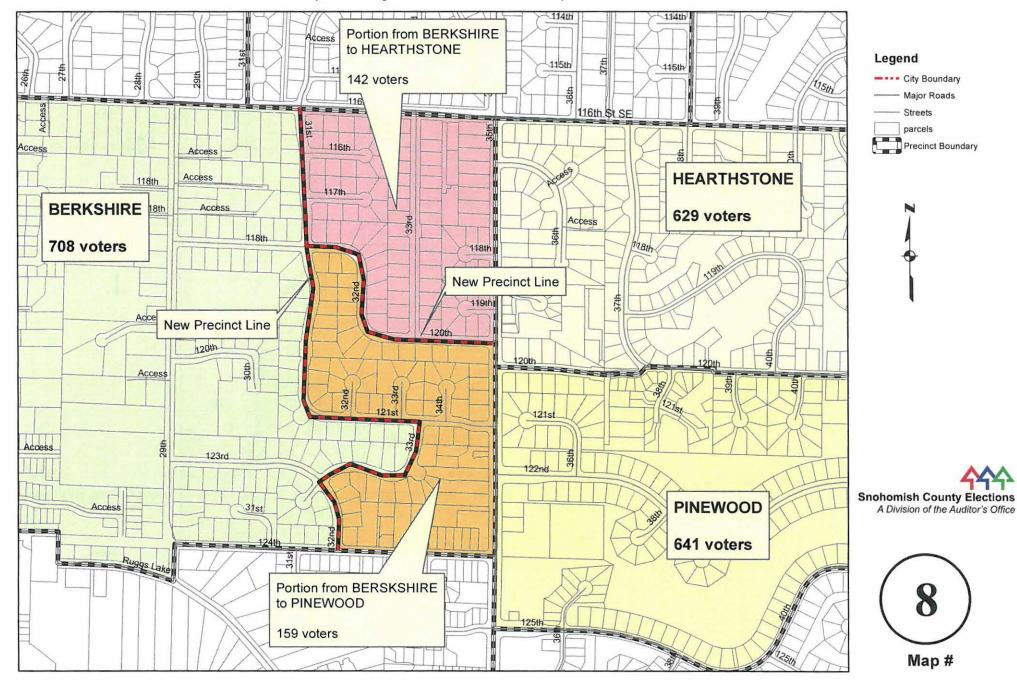
(County Council District 4)



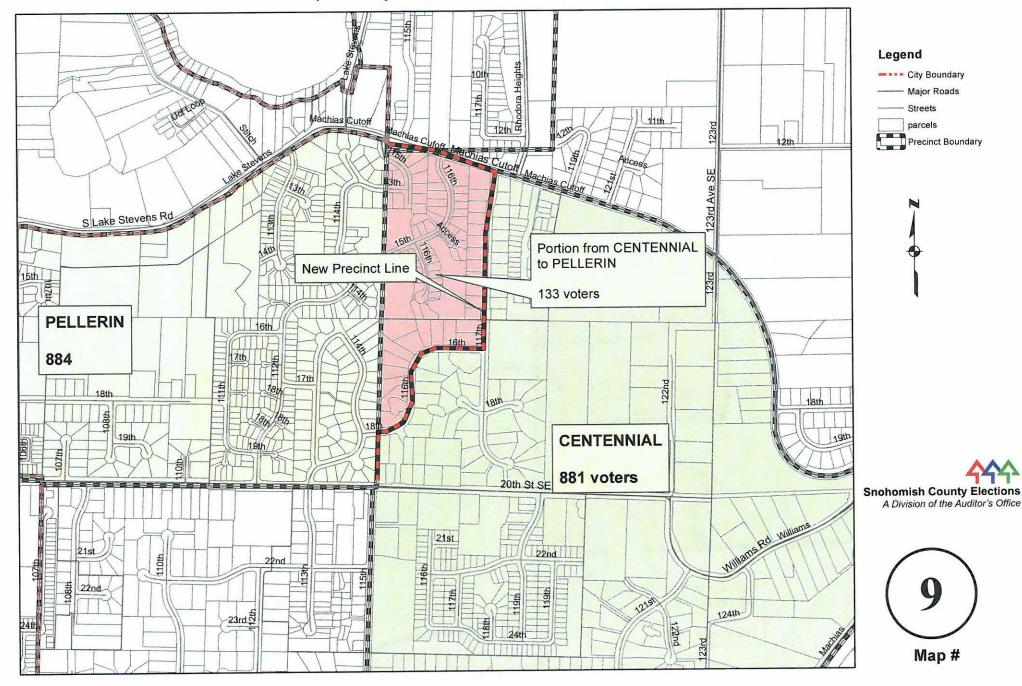
WILLOWDALE to DANVERS (new) to reduce voter count



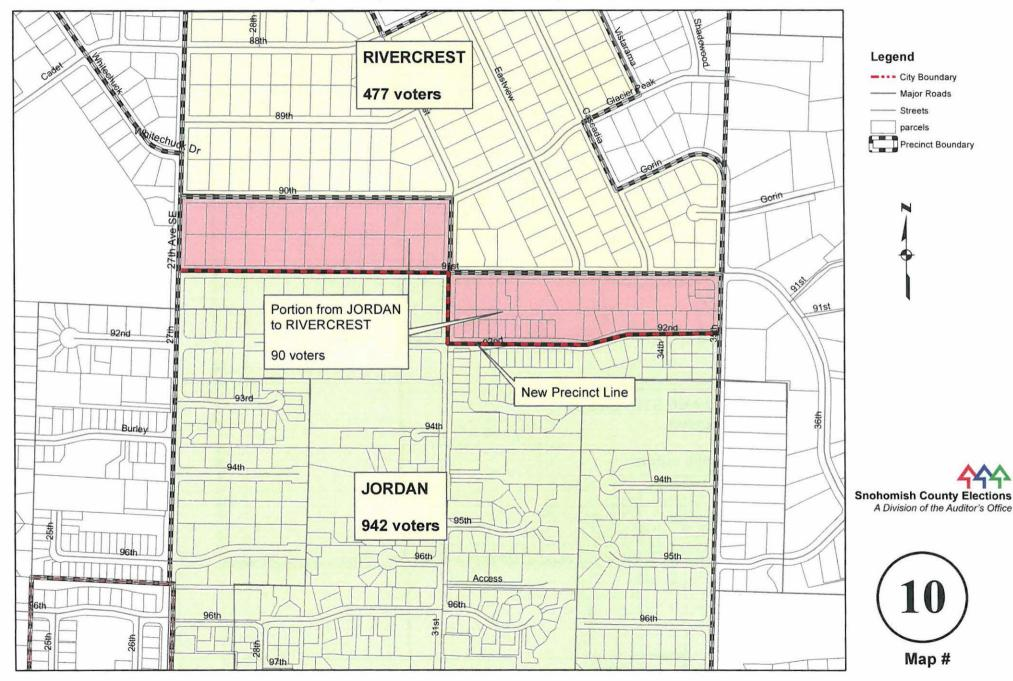
BERKSHIRE to HEARTHSTONE & PINEWOOD to reduce voter count



CENTENNIAL to PELLERIN to reduce voter count



JORDAN to RIVERCREST to reduce voter count



LAKE STEVENS 19 into LAKE STEVENS 29 (new)

