Adopted: 04/24/13 Effective: 05/06/13

SNOHOMISH COUNTY COUNCIL SNOHOMISH COUNTY, WASHINGTON

ORDINANCE NO. 13 -019

ADOPTING CHANGES IN VOTING PRECINCTS PURSUANT TO RCW 29A.16.040, RCW 29A.16.050 AND CHAPTER 2.47 SCC; AMENDING CHAPTER 2.47 SNOHOMISH COUNTY CODE

WHEREAS, SCC 2.47.040(2) provides that the County Auditor may temporarily adjust precinct boundaries to maintain conformance with applicable state laws, and that such revisions to voting precincts must be submitted to the County Council for adoption by ordinance no later than May 1 of each year; and

WHEREAS, Exhibit A attached hereto sets forth the precinct changes made by the Auditor since April 21, 2012, including those temporarily adjusted to maintain conformance with applicable state law, resulting in the creation of 3 new voting precincts for a total of 759 voting precincts in Snohomish County as of April 29, 2013. Exhibit A details 6 changes to precincts due to city annexations and 16 administrative changes due to growth in the number of voters in a precinct and other administrative boundary adjustments;

NOW, THEREFORE, BE IT ORDAINED:

- Section 1. The Council finds that pursuant to the authority of SCC 2.47.040(2), the Auditor has made those adjustments to precinct boundaries since April 21, 2012 that are set forth in Exhibit A attached hereto and incorporated herein by this reference.
- Section 2. Snohomish County Code Section 2.47.030, last amended by Ordinance 12-016 on April 4, 2012, is amended to read:

2.47.030 Precincts adopted.

- (1) The adopted voting precinct boundaries for the county are those set forth in the precinct map books maintained on file with the clerk of the council and the Snohomish county auditor's office, subject to revision from time to time in accordance with SCC 2.47.040.
- (2) To implement boundary changes resulting from redistricting following the federal decennial census and to implement changes that are necessary to maintain conformance with applicable laws in accordance with SCC 2.47.040, the precinct

boundaries adopted by subsection (1) are revised cumulatively as set forth in the following documents:

- (a) Exhibit A attached to Ordinance 02-016.
- (b) Exhibit A attached to Ordinance 03-046.
- (c) Exhibit A attached to Ordinance 04-054.
- (d) Exhibit A attached to Ordinance 05-037.
- (e) Exhibit A attached to Ordinance 06-035.
- (f) Exhibit A attached to Ordinance 07-028.
- (g) Exhibit A attached to Ordinance 08-061.
- (h) Exhibit A attached to Ordinance 09-021.
- (i) Exhibit A attached to Ordinance 10-015.
- (j) Exhibit A attached to Ordinance 11-012.
- (k) Exhibit A attached to Ordinance 12-016.
- (1) Exhibit A attached to Ordnance 13-019

Copies of these documents are on file with the clerk of the council and the

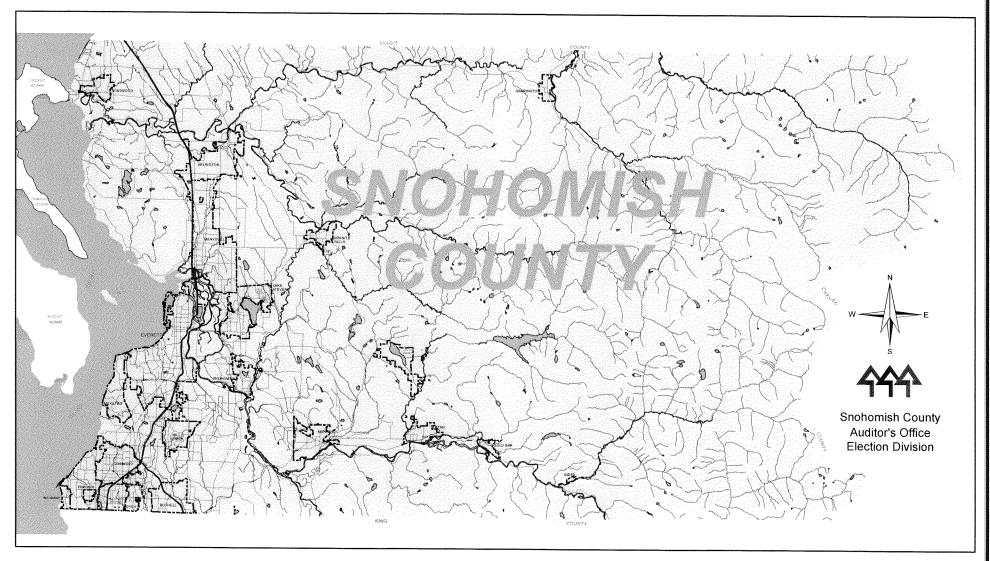
Snohomish county auditor's office.	
PASSED this 24 h day of 1	fpil , 2013.
	SNOHOMISH COUNTY COUNCIL Snohomish County, Washington
	Chlade
ATTEST:	Chairperson
Landy Sud	
Clerk of the Council, Assistant	
APPROVED () EMERGENCY	
() VETOED	DATE: 4/24/13
	County Executive
ATTEST:	•

Approved as to form only:

eputy Prosecuting Attorney

Ordinance No. 13-**Q** 9
Adopting Changes to Voting Precincts; Amending Chapter 2.47 SCC

PRECINCT CHANGES 2013



Snohomish County Auditor Carolyn Weikel

Statistics For 2013 Precinct Adjustments

City precincts changed due to annexations	6
Changes due to Administrative Adjustments	16
Total number of changes	22
New precincts created (not including no registered voters (NRV) precincts)	3
Precincts dissolved	0
Last year's number of precincts	756
New total number of precincts	759

CONGRESSIONAL DISTRICT PRECINCT COUNT

DISTRICTS	4/27/2012	4/29/2013	Estimated Voters
CONGRESSIONAL DISTRICT #1	289	291	157,222
CONGRESSIONAL DISTRICT #2	409	410	226,420
CONGRESSIONAL DISTRICT #7	<u>58</u>	<u>58</u>	31,980
Totals	756	759	415,622

LEGISLATIVE DISTRICT PRECINCT COUNT

DISTRICTS	4/27/2012	4/29/2013	Estimated Voters
LEGISLATIVE DISTRICT #1	104	104	61,044
LEGISLATIVE DISTRICT #10	35	36	18,877
LEGISLATIVE DISTRICT #21	131	132	77,174
LEGISLATIVE DISTRICT #32	71	71	38,216
LEGISLATIVE DISTRICT #38	137	137	71,435
LEGISLATIVE DISTRICT #39	121	121	63,365
LEGISLATIVE DISTRICT #44	<u>157</u>	<u>158</u>	85,511
Total	756	759	415,622 Page 3

COUNTY COUNCIL DISTRICT PRECINCT COUNT

DISTRICTS	<u>4/27/2012</u> <u>4/29/201</u>	Estimated Voters
COUNCIL DISTRICT #1	159 15	9 86,297
COUNCIL DISTRICT #2	141 14	2 73,958
COUNCIL DISTRICT #3	141 14	2 80,789
COUNCIL DISTRICT #4	149 14	8 86,945
COUNCIL DISTRICT #5	<u>166</u> <u>16</u>	<u>8</u> 87,633
Totals	756 75	9 415,622
		Page 4

CRITERIA FOR ADJUSTING PRECINCT BOUNDARIES

To identify issues pertaining to precinct boundaries and the functional areas which might be impacted by the population, portions, descriptions and number of voting precincts, various factors have been reviewed. These include:

1. Boundary limitations

Legal requirements mandated by various RCW's require that precinct boundaries do not cross Congressional, Legislative, Judicial, County Council or Municipal boundaries. These limitations might 'force' the creation of some precincts well below the target size.

2. Number of registered voters

The total number of registered voters per precinct shall not exceed the limit of 1000 as set by the Snohomish County Council in SCC 2.47 (amended 2012).

3. Precincts with school district splits

Since School Districts are one of the most active districts having elections within the county, precincts with multiple school districts will be kept to an absolute minimum.

4. Growth potential of area

Growth potential is based on factors such as areas being within Urban Growth Areas and land parcel availability. Growth potential will be a factor in determining how close to the target size each precinct should be.

5. Precincts with multiple district splits

Areas with a large number of portions will be reviewed as to the possibility of reducing district splits within precinct boundaries.

6. Discontinuous precinct portions

Due to city annexations, various precincts have developed parts that are no longer contiguous with the main area of that precinct. These "islands" will be studied for possible merger into adjacent precincts.

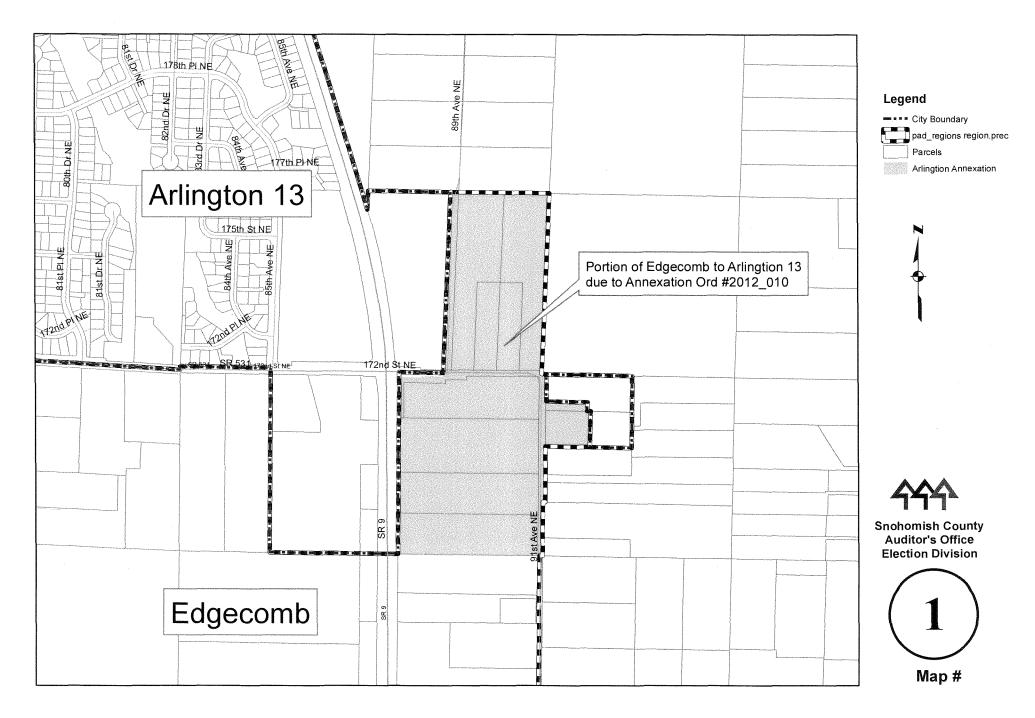
7. Use of Census Boundary Standards

In all cases of boundary changes, Census Boundary Standards will be used where possible to designate new precinct lines.

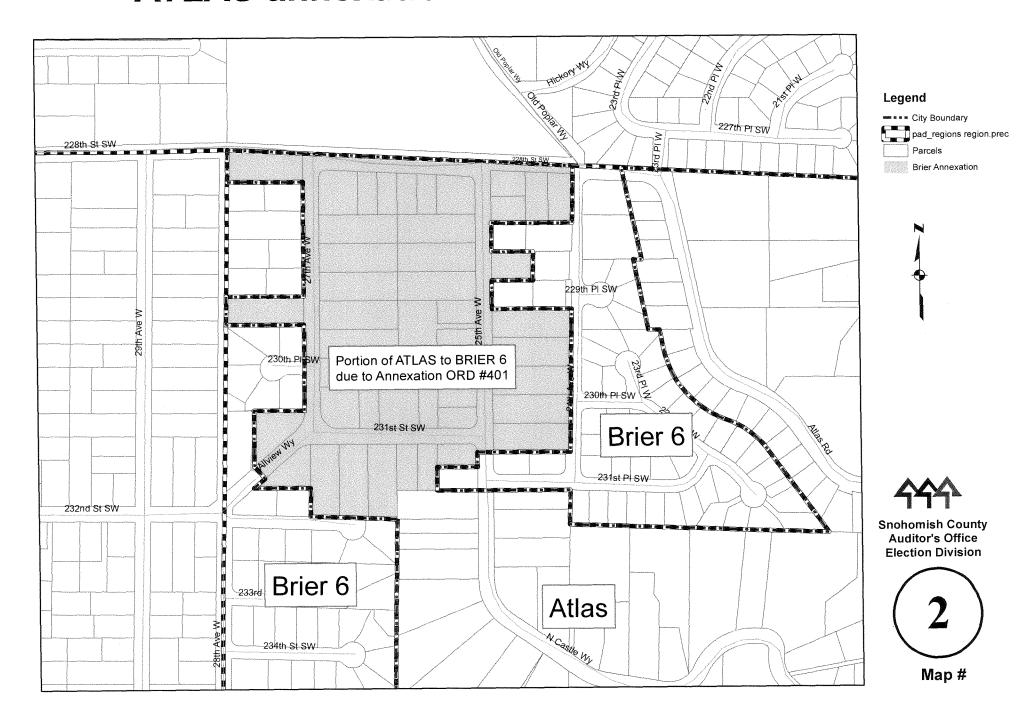
			VOTERS BEFORE TRANSFERRED VOTERS AFTER COMMENT				
ΓΥ	ANNE	XATIONS					
	From	Edgecomb	527	-15	512	Star Annexation	
1	То	Arlington 13	760	15	775	SCC: 06/27/2012	
	From	Atlas	789	-63	726	Allview Annexation	
2	То	Brier 6	327	63	390	Election: 11/6/2013	
	From	Kingman	919	-7	912	Bloomberg Hill Island	
3	То	Bothell 32	565	7	572	SCC: 12/31/2012	
DMI	NISTR	ATIVE CHANGES					
DMI			1055	-479	576	Split due to >1000 RV	
DM I	NISTR From To	ATIVE CHANGES Alicia Lunds Gulch	1055 0	-479 479	576 479	Split due to >1000 RV Completed:	
	From	Alicia				•	
	From To	Alicia Lunds Gulch	0	479	479	Completed:	
4	From To From	Alicia Lunds Gulch Boulder	0 1146	479 -339	479 807	Completed: Split due to >1000 RV	
4	From To From To	Alicia Lunds Gulch Boulder North Fork	0 1146 0	479 -339 339	479 807 339	Completed: Split due to >1000 RV Completed:	
5	From To From To From	Alicia Lunds Gulch Boulder North Fork Lake Stevens 19	0 1146 0 1072	479 -339 339 -498	479 807 339 574	Completed: Split due to >1000 RV Completed: Split due to >1000 RV Completed:	
5	From To From To From To From	Alicia Lunds Gulch Boulder North Fork Lake Stevens 19 Lake Stevens 28	0 1146 0 1072 0	479 -339 339 -498 498	479 807 339 574 498	Completed: Split due to >1000 RV Completed: Split due to >1000 RV	
5	From To From To From To From	Alicia Lunds Gulch Boulder North Fork Lake Stevens 19 Lake Stevens 28 Lakewood	0 1146 0 1072 0	479 -339 339 -498 498 0	479 807 339 574 498 0	Completed: Split due to >1000 RV Completed: Split due to >1000 RV Completed: Correction to original Leg Change	

	From	NRV Parkway (dissolve)	0	0	0	Redistricting Commission Authority
9	То	Glen Acres	14	0	14	Completed 5/3/2012
	From	NRV Mill Creek (dissolve)	0	0	0	Redistricting Commission Authority
10	То	Mill Creek 7	21	0	21	Completed 5/3/2012
	From	NRV Everett BNRR (dissolve)	0	0	0	Redistricting Commission Authority
11	То	Evertt 49	601	0	601	Completed 5/3/2012

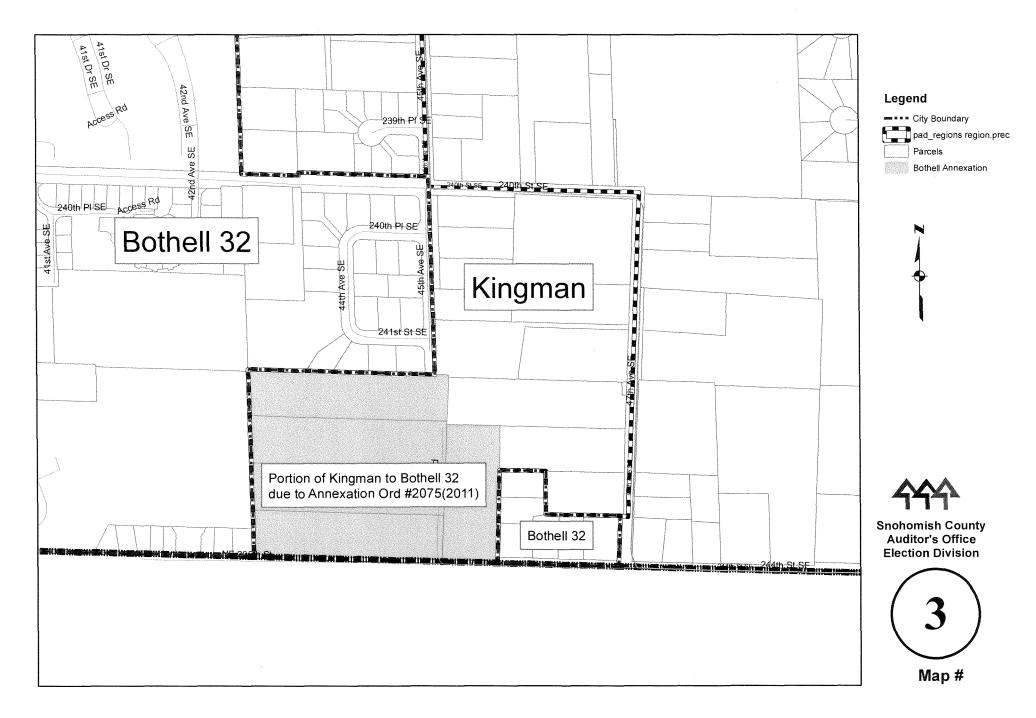
EDGECOMB annexation into ARLINGTON 13



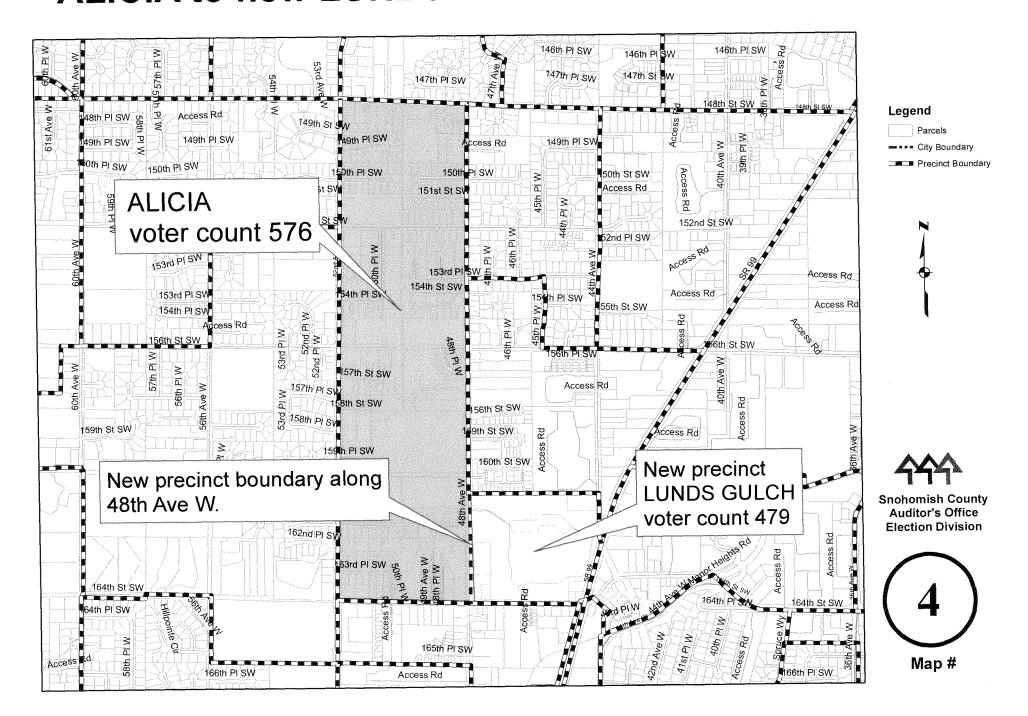
ATLAS annexation into BRIER 6



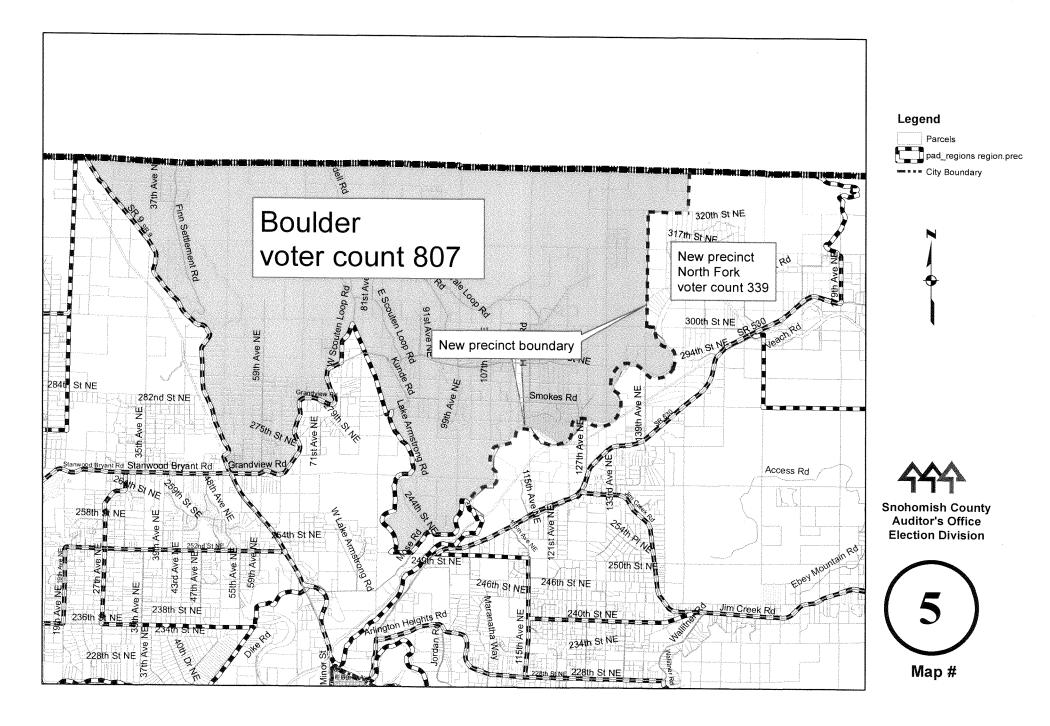
KINGMAN annexation into BOTHELL 32



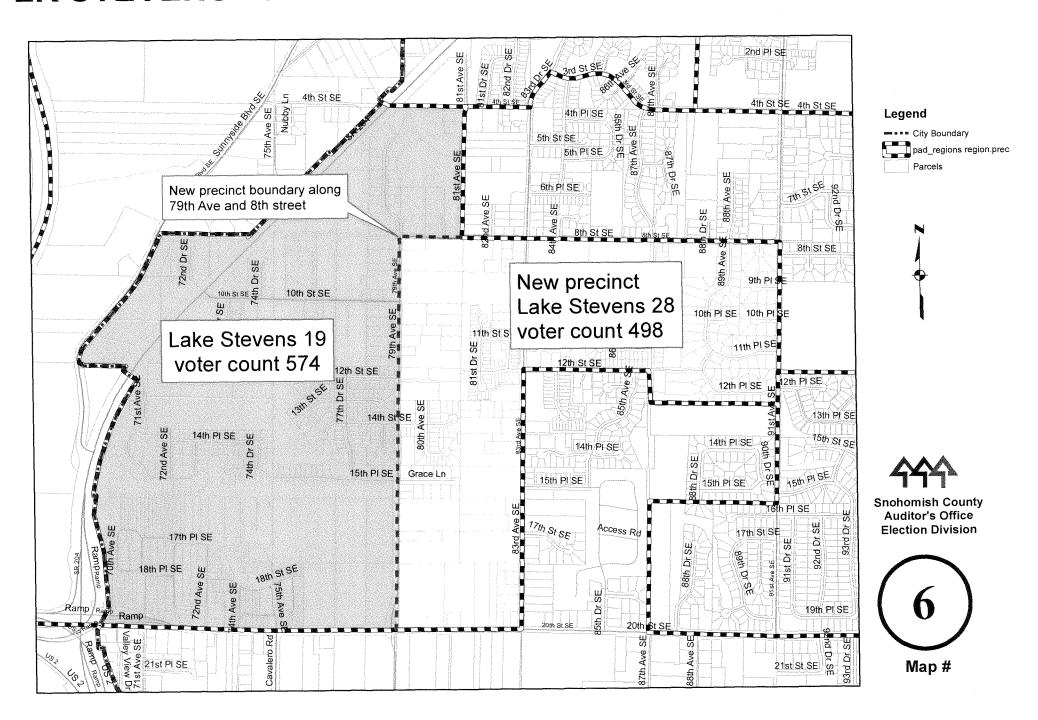
ALICIA to new LUNDS GULCH reduce voter count



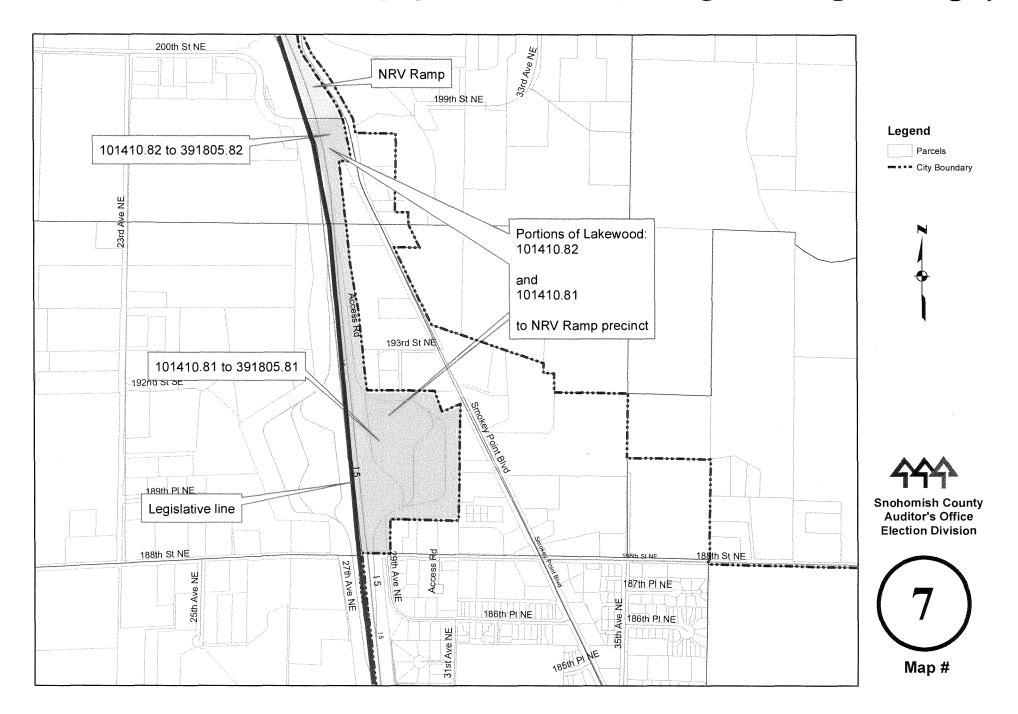
BOULDER to new pct NORTH FORK reduce voter count



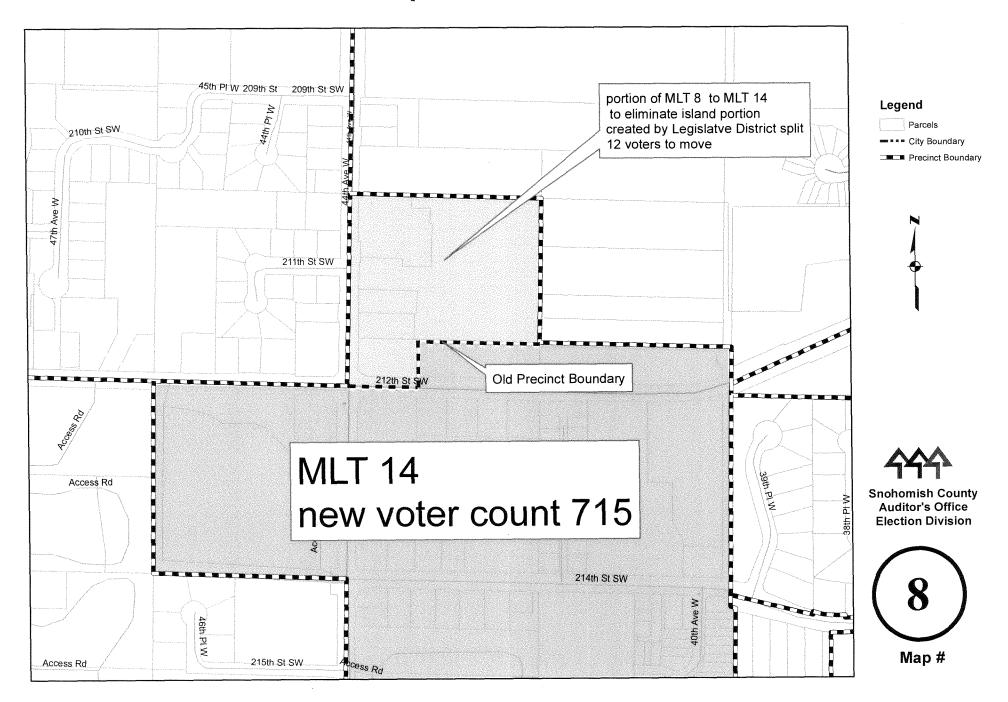
LK STEVENS 19 to new LK STEVENS 28 reduce voter count



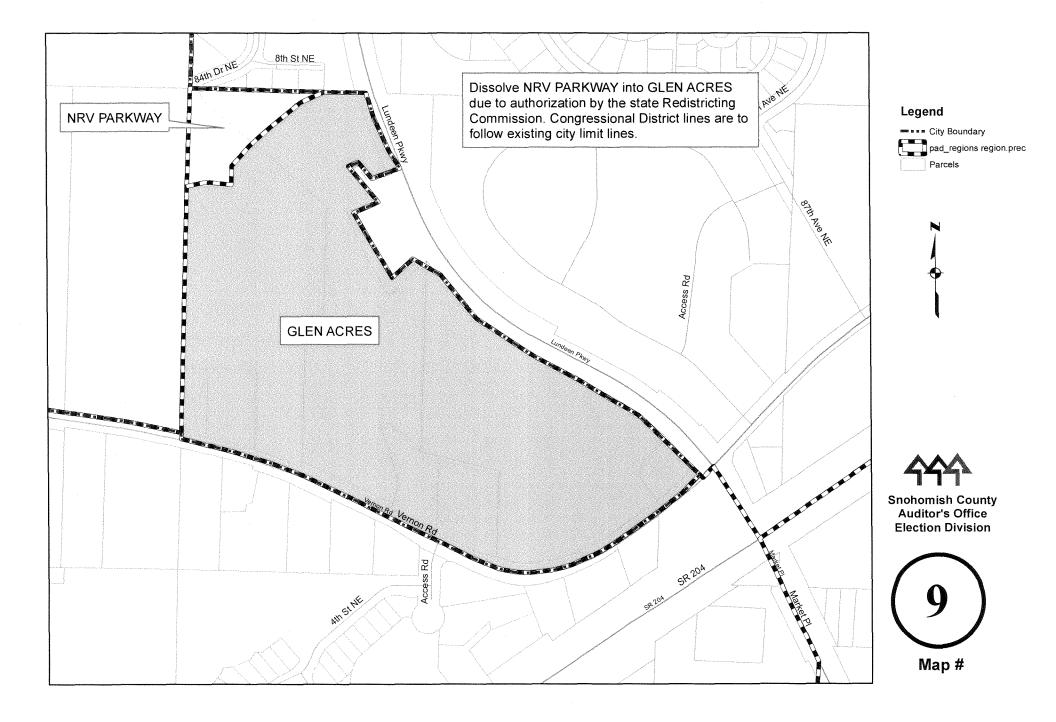
Lakewood - NRV Ramp (Correction to Original Leg Change)



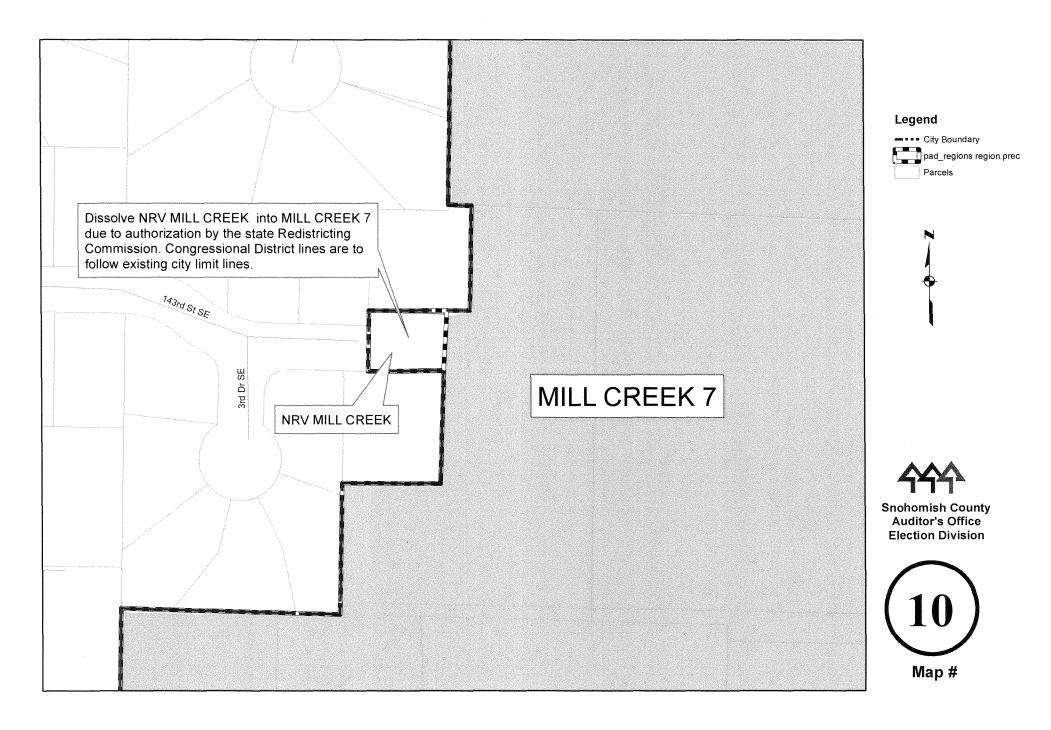
MLT 8 into MLT 14 (Eliminate Precinct Island)



NRV PARKWAY dissolved into GLEN ACRES



NRV MILL CREEK dissolved into MILL CREEK 7



NRV Everett BNRR dissolved into Everett 49

